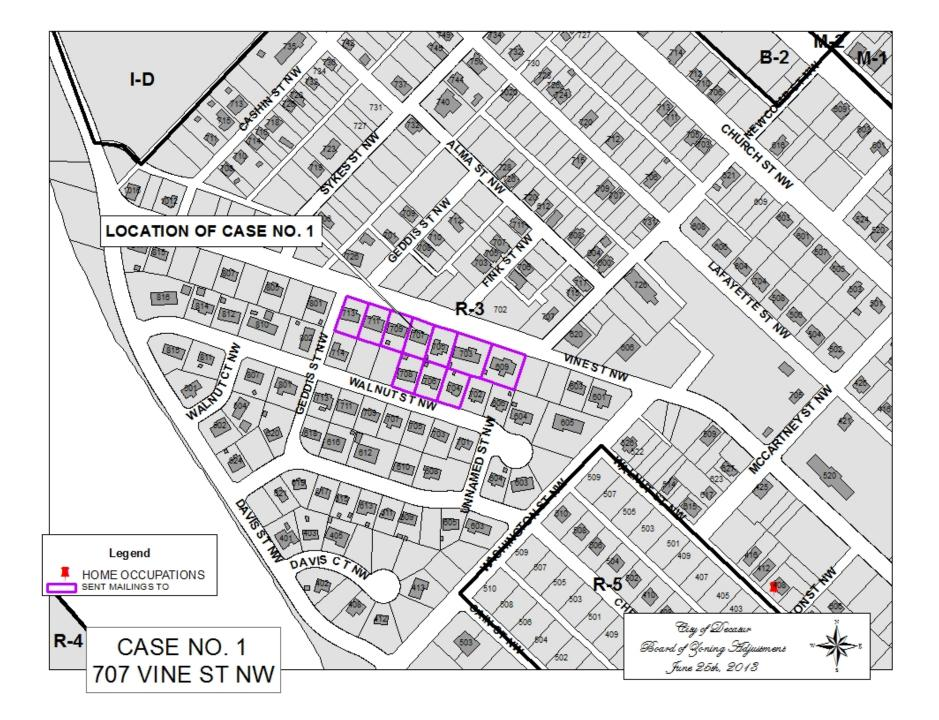
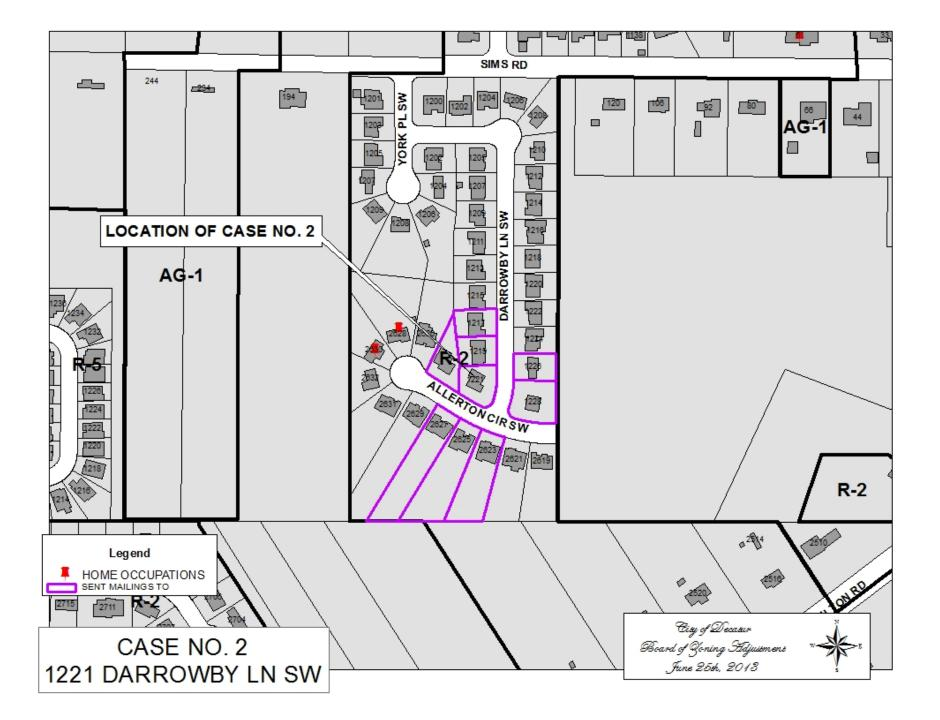
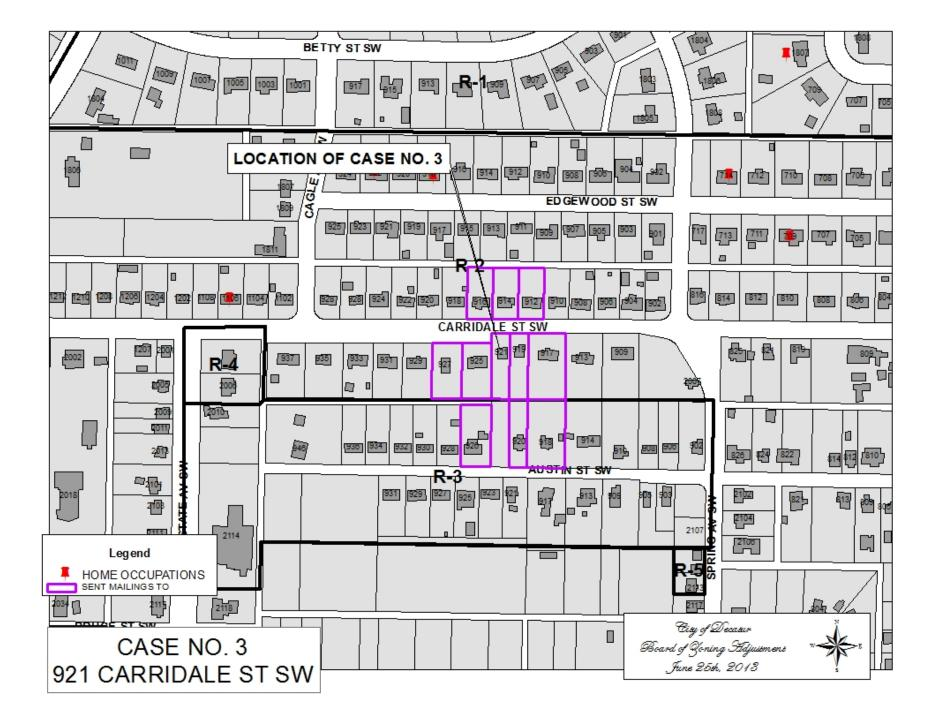
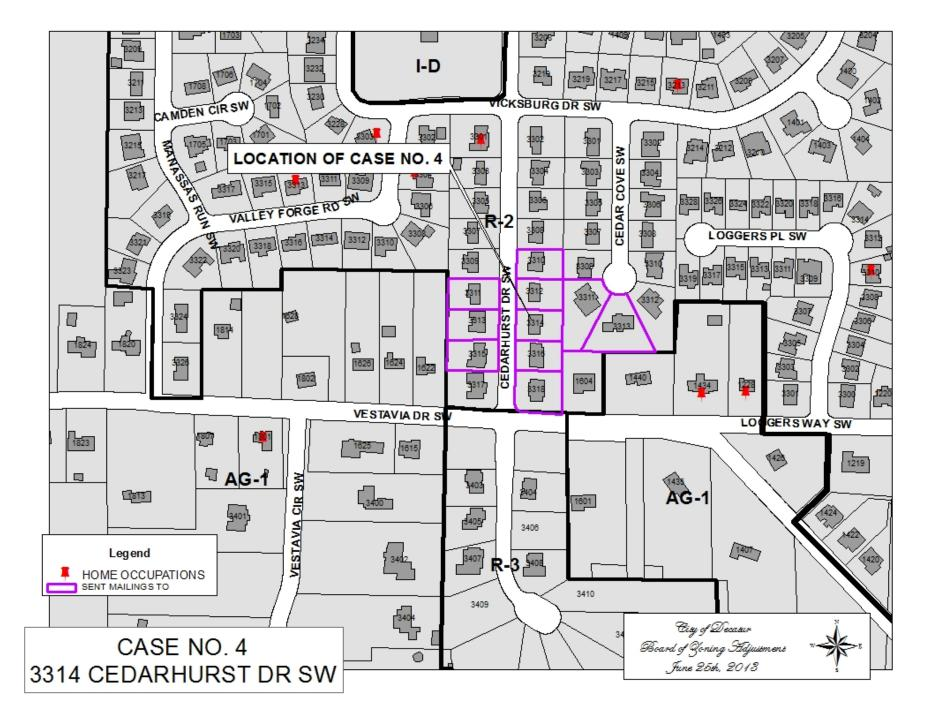


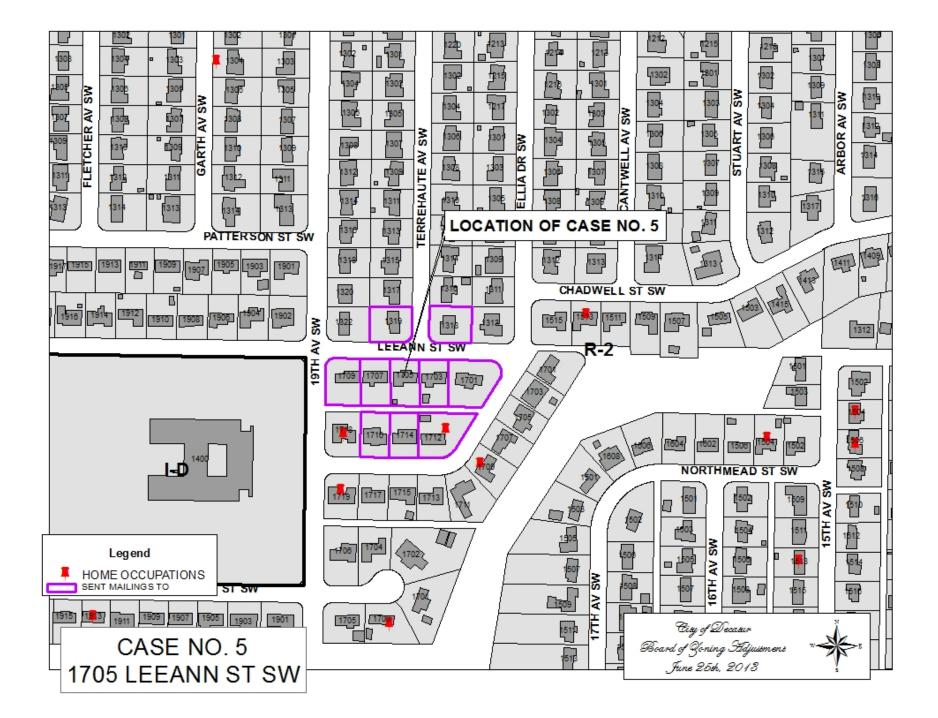
Board of Zoning Adjustment July 30th, 2013



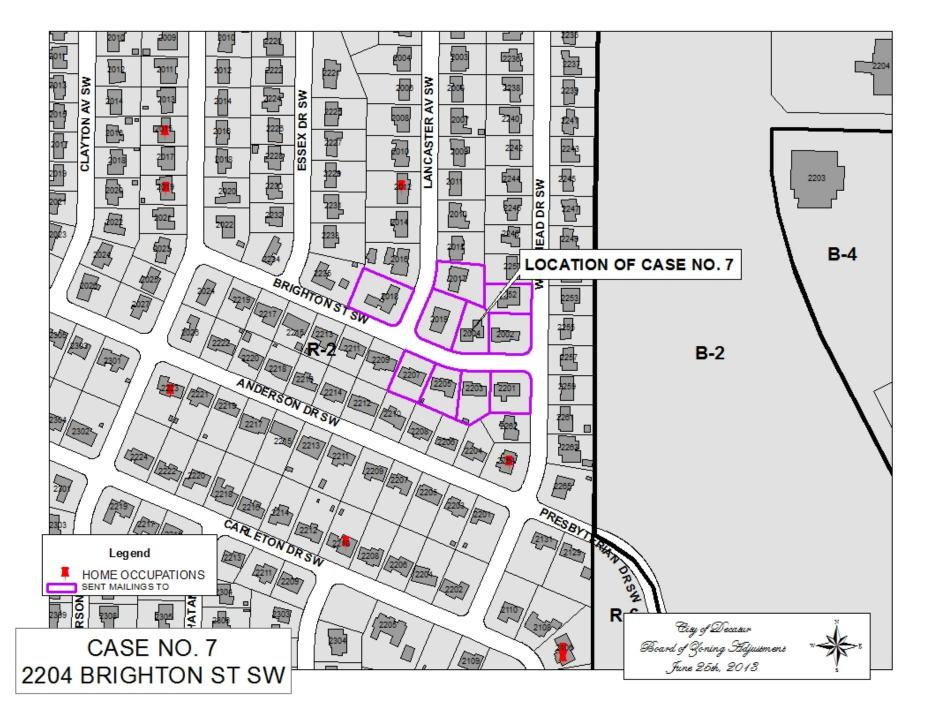


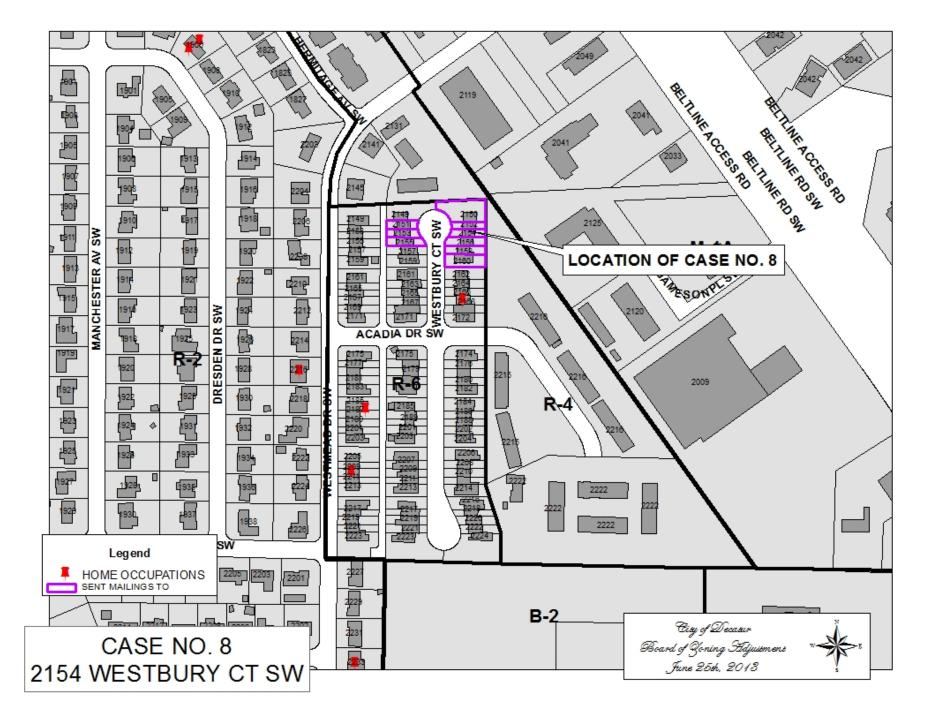




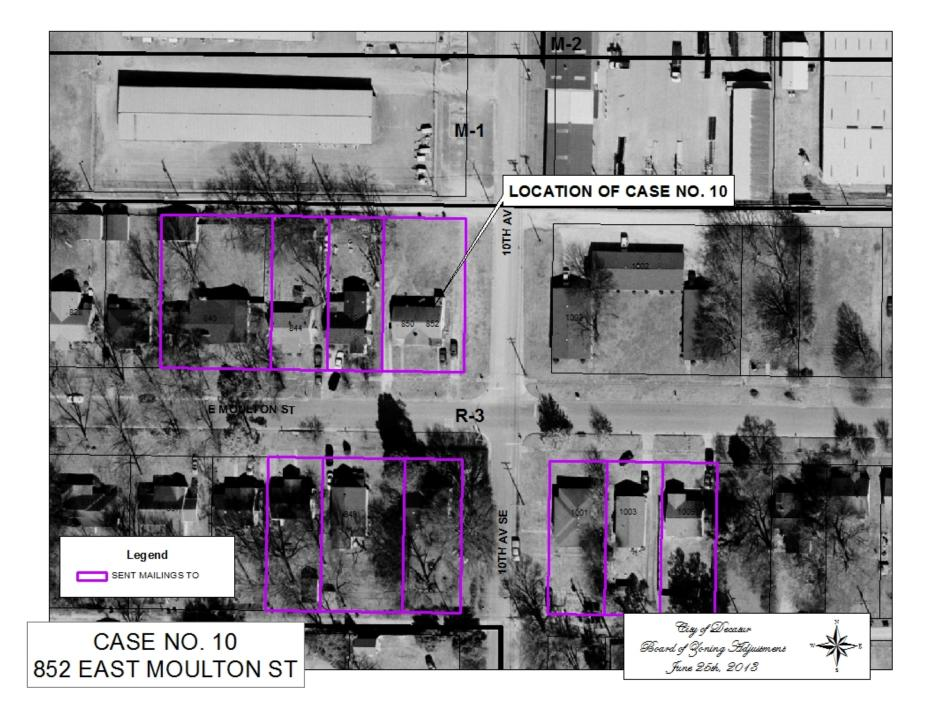


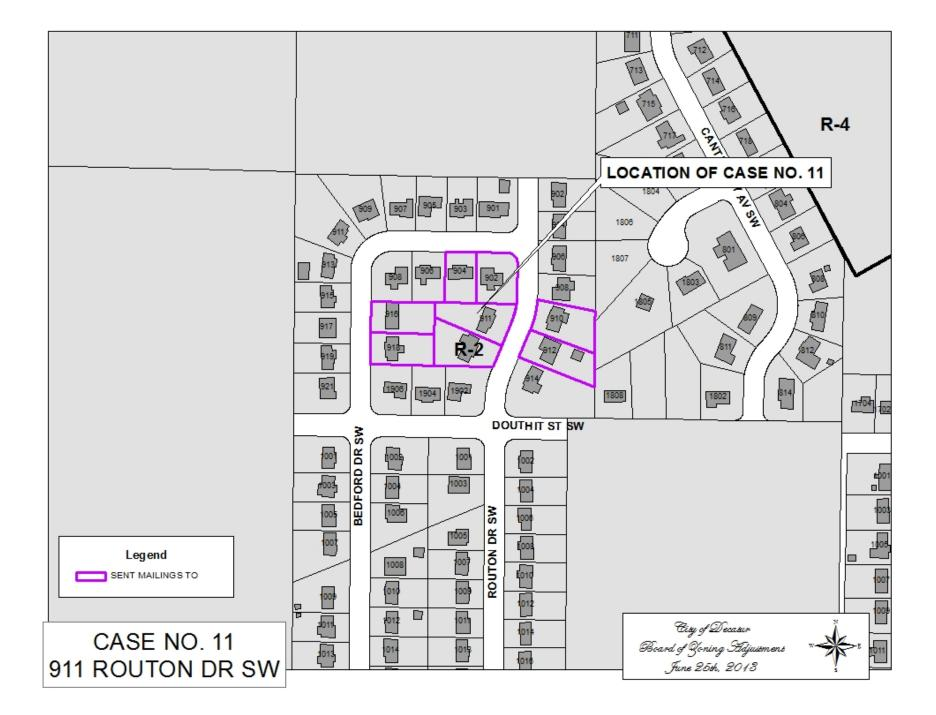




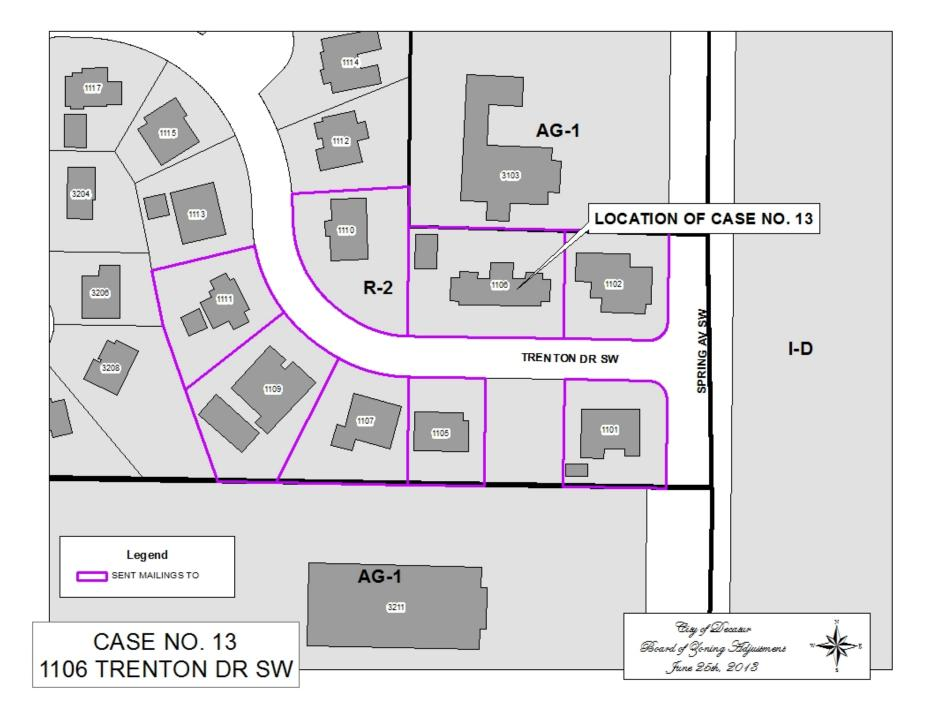




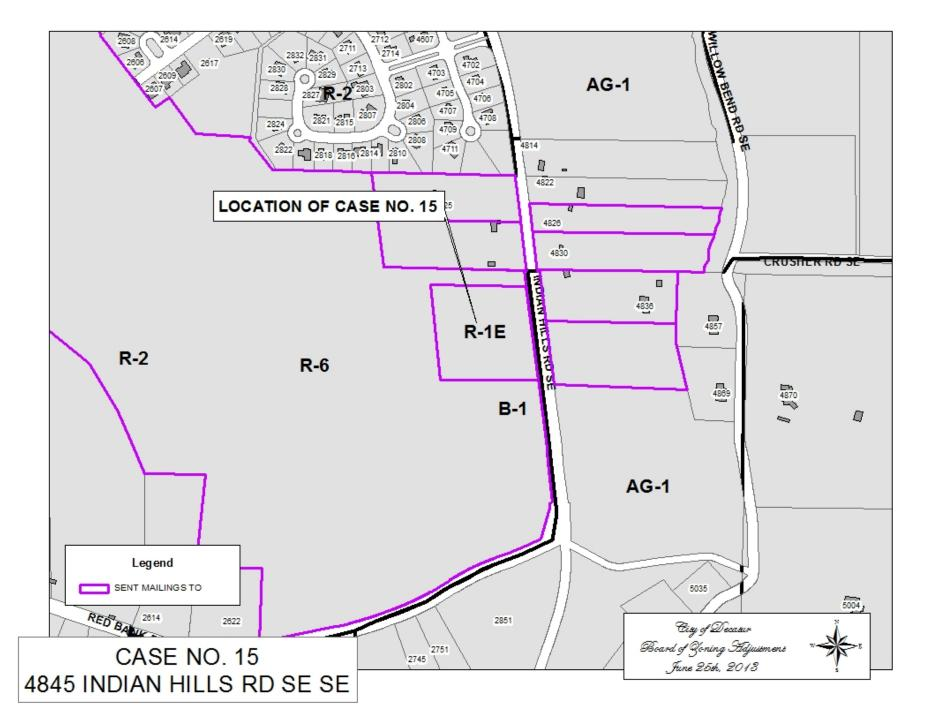














AERIAL WITH CONTOURS OF CASE 15




CASE 15 CENTER OF BACK YARD LOOKING NORTH TOWARD PROPOSED SITE




CASE 15 LOOKING SOUTH FROM REAR OF HOUSE



CAES 15 SLOPE OF 5 FEET IMMEDIATELY AFTER LEVEL AREA



CASE 15 STANDING AT BASE OF SLOPE AND LOOKING AT HOUSE



CASE 15

